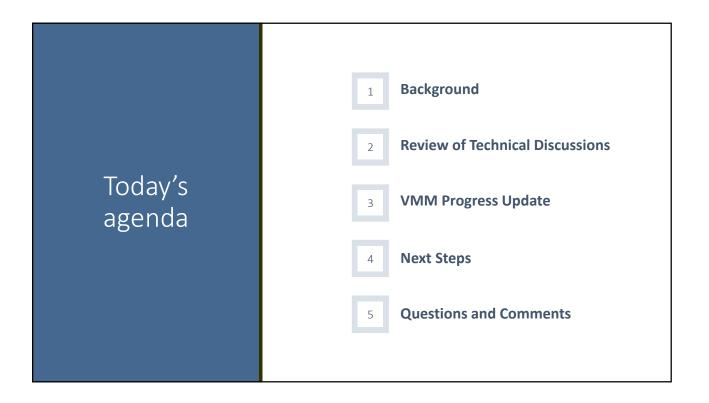


Modeling Team

JD Ross Leahy (Presenter), Adam Byrd, Alex Suchar





Today's discussion topics

- Feedback or comments on recent technical discussion sessions
- Current status of our work on the vessel movement module
- Ways to improve upcoming webinars and discussions

Legislative background

- ESHB 1578 was passed in 2019 to reduce the risk of oil spills, and protect Southern Resident Killer Whales
- Ecology's Spills Program tasked to undertake or assist with multiple policy initiatives in the bill, including the development of an oil spill risk model



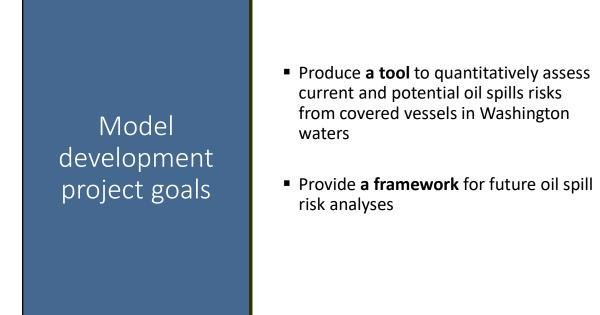
Our project team

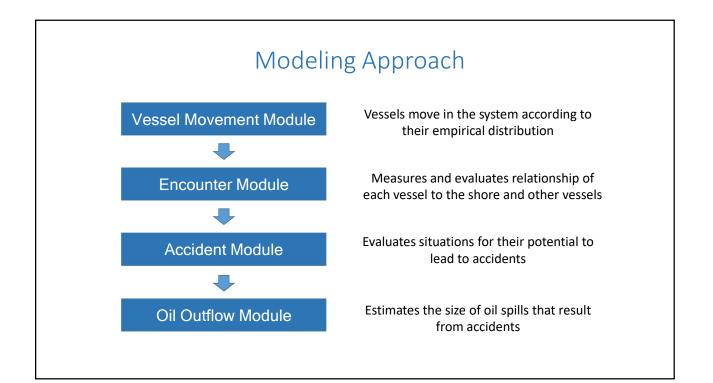


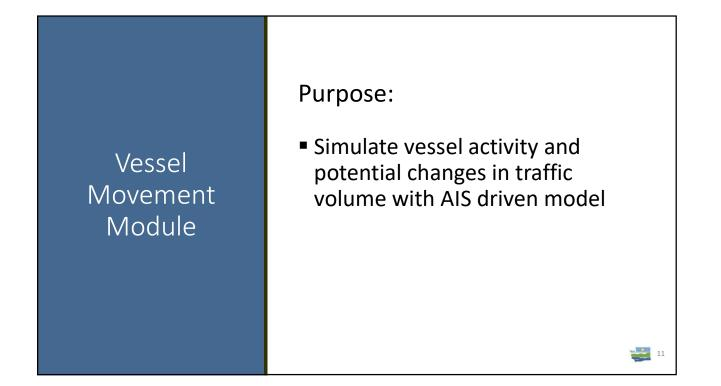
Database administration, Geographic Information Systems

- Alex Suchar, PhD Statistical and mathematical modeling
- JD Ross Leahy, Licensed Master Maritime operations

Research philosophy	Transparent	 Open Inclusive
	Reproducible	Well documentedMethodologically sound
	Credible	Peer reviewedValidated
		8

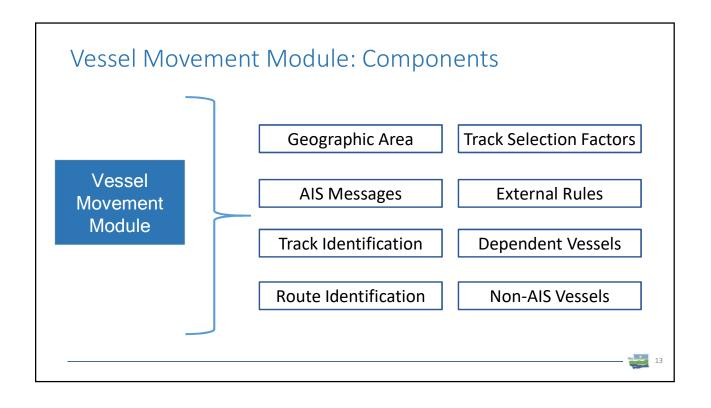


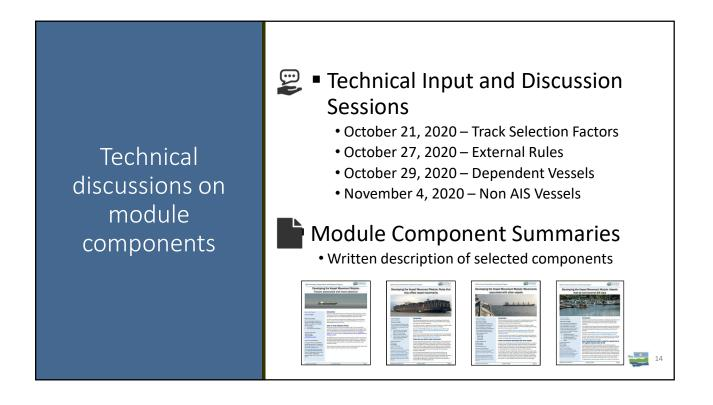


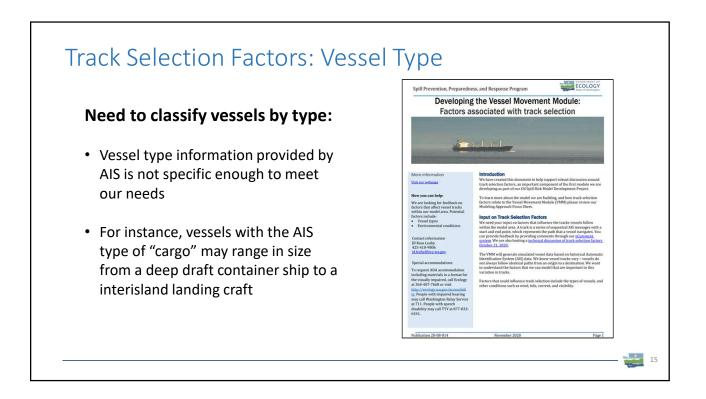


Vessel Movement Module Review

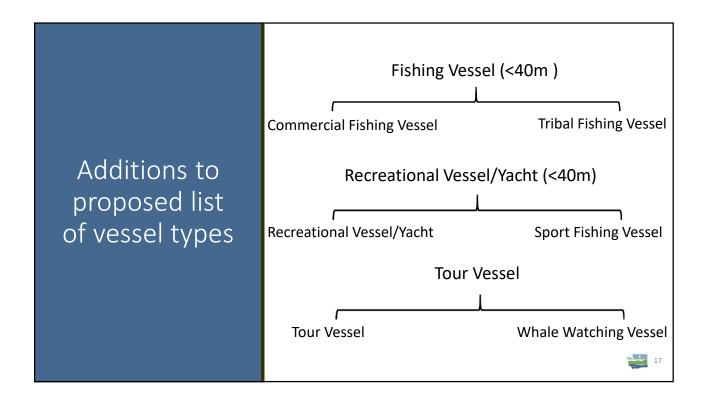
Identify vessel tracks
Collect tracks into routes
Statistical analysis of factors that could affect vessel distribution on tracks
Simulate vessels on tracks based on distribution
Simulate additional rules and non route based vessels

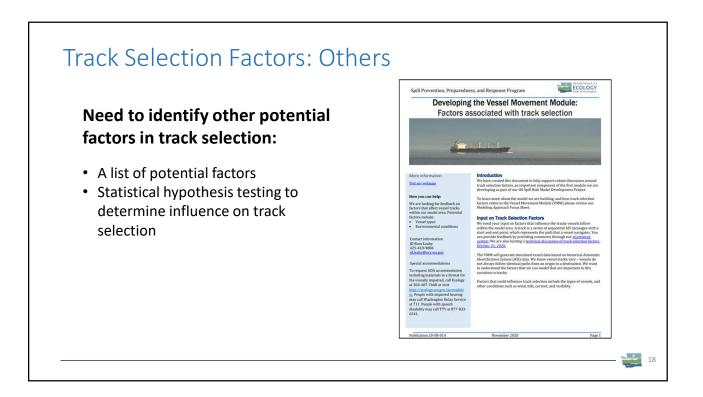






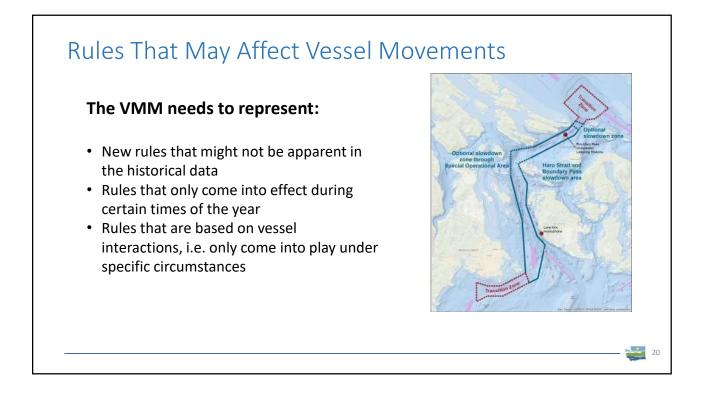
Track Selection Factors: Vessel Type **Proposed list of vessel types** Assist/Escort Tug Large Rec. Vessel/Yacht (>40m) Smaller Harbor Tug ATB (Articulated Tug and Barge) Liquefied Gas Tanker Tanker/Chemical Tanker **Bulk Carrier** Mono-hull Passenger Ferries **Tour Vessel Car Ferries** Other/Unassigned Towing Vessel (Non-Oil) Other tugboats and workboats Towing Vessel (Oil) **Container Ship** Crude Tanker **Pilot Boat** Towing Vessel (Oil) – Bunkering **Cruise Ships** Pocket Cruise Ship (>40m) Military/USCG Vessels (>40m) Vehicle Carrier **Fast Passenger Ferries Product Tanker** Fishing Vessel (<40m) Product Tanker – Bunkering General/Other Cargo Ship Rec. Vessel/ Yacht (<40m) General/Other Cargo Vessel (<40m) Research Vessel Large Fishing Vessel (>40m) Search/Mil/USCG (<40m)

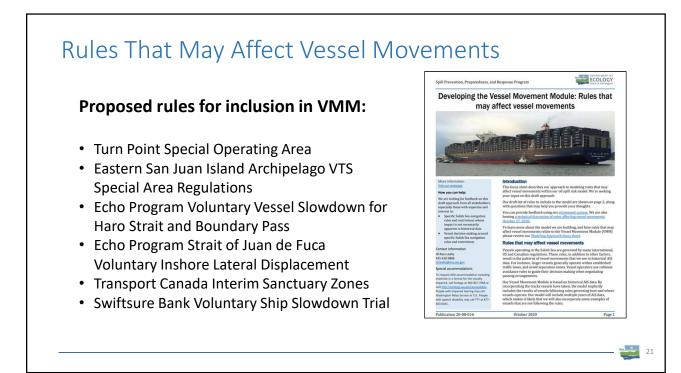


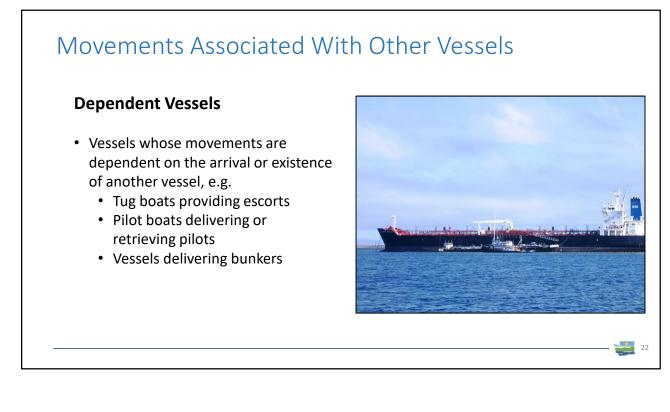



<section-header><section-header><section-header><section-header><section-header><section-header><section-header><section-header><section-header><section-header><section-header><section-header><list-item><list-item><list-item><section-header><section-header><list-item><list-item><list-item><list-item><list-item><list-item><list-item><list-item><list-item><list-item><list-item><list-item><list-item><list-item><list-item><list-item><list-item>

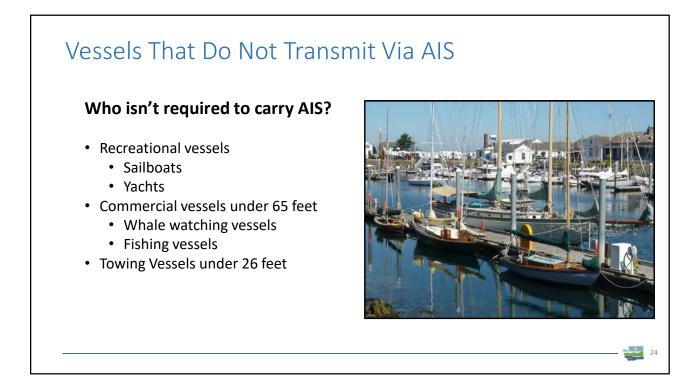
- Day of the week
- Domestic vs International Flag

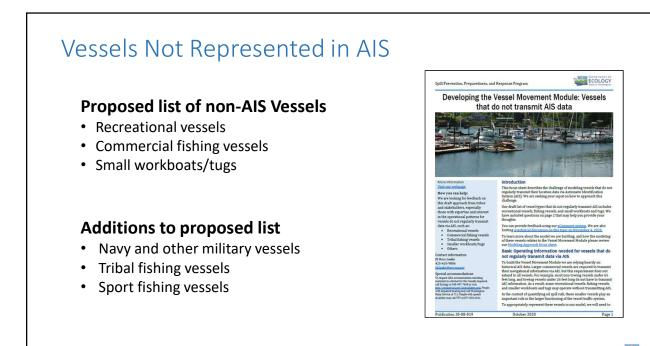


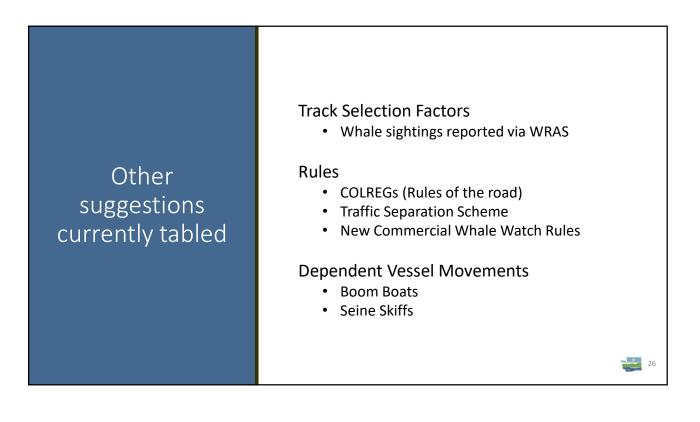












VMM Development Progress

Adjustments to Routing Strategy

- Route based vs non-route based vessels
- Identification of route segments and waypoints
- Concept of vessel journey and journey network

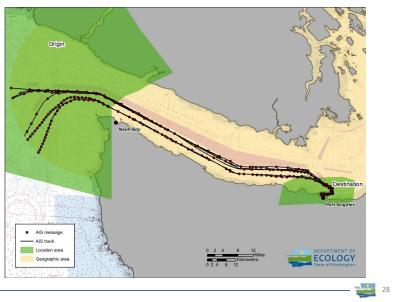


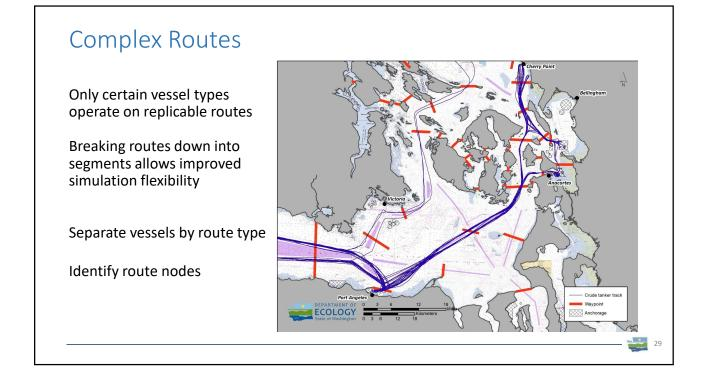
Route Identification

Many vessels share common origins and destinations

Each has a unique track

A route = a collection of tracks with the same origin and destination



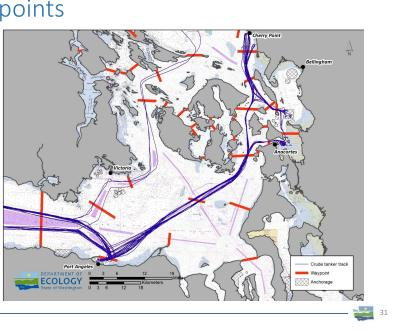


Route Based Vessels	Partially Route Based Vessels	Non-Route Based Vessels
 ATB Bulk Carrier Container Ship Crude Tanker Cruise Ship General/Other Cargo Ship Large Fishing Vessel (>40m) Liquefied Gas Tanker Product Tanker Tanker/Chemical Tanker Vehicle Carrier 	 Large Recreational Vessel/Yacht Military/USCG Vessel Pocket Cruise Ship Product Tanker – Bunkering Towing Vessel (Non-Oil) Towing Vessel (Oil) Towing Vessel (Oil) – Bunkering 	 Assist/Escort Tug Fishing Vessel General/Other Cargo Vessel Other Other tugboat or workboat Pilot Boat Recreational Vessel/ Yacht Research Vessel Search and Rescue/Military/USCG Smaller Harbor Tug Sport Fishing Tour Vessel Tribal Fishing Whale and Wildlife Watching



Waypoints are the intersections along a route

Identified waypoints are now included in our list of origins and destinations



Vessel Journey and Journey Network

Vessel Journey starts when a vessel enters the model geographic area, and ends upon departure.

Vessel Journey Network is a collection of route segments connected by waypoints.

Time at anchor or facility is incorporated as a unique part of Vessel Journey.

